

Serbia Planning of Spatial ంర Institute of Architecture and Urban Институт за архитектуру и урбанизам Србије

2ND INTERNATIONAL SCIENTIFIC CONFERENCE

REGIONAL DEVELOPMENT, SPATIAL PLANNING AND STRATEGIC GOVERNANCE

Conference Proceedings



Institute of Architecture and Urban & Spatial Planning of Serbia

2nd INTERNATIONAL SCIENTIFIC CONFERENCE

REGIONAL DEVELOPMENT, SPATIAL PLANNING AND STRATEGIC GOVERNANCE -RESPAG 2013

Conference Proceedings

Belgrade, May 22 - 25, 2013

$2^{\rm ``}$ INTERNATIONAL SCIENTIFIC CONFERENCE REGIONAL DEVELOPMENT, SPATIAL PLANNING AND STRATEGIC GOVERNANCE

Conference Proceedings

IAUS, May, 2013, Belgrade

PUBLISHER

Institute of Architecture and Urban & Spatial Planning of Serbia (IAUS) Belgrade, 11000 Bulevar kralja Aleksandra 73/II Fax: (381 11) 3370-203, tel. (381 11) 3370-091 E-mail: iaus@EUnet.rs, www.iaus.ac.rs

FOR THE PUBLISHER

Igor Marić, Director

PUBLISHING COUNCIL

Mila Pucar, President, IAUS, Belgrade Jasna Petrić, Vice-president, IAUS, Belgrade Tamara Maričić, Secretary of the Publishing Council, IAUS, Belgrade Branislav Bajat, University of Belgrade, Faculty of Civil Engineering, Belgrade Milica Bajić - Brković, University of Belgrade, Faculty of Architecture, Belgrade Dragana Bazik, University of Belgrade, Faculty of Architecture, Belgrade Branka Dimitrijević, Glasgow Caledonian University, Glasgow Milorad Filipović, University of Belgrade, Faculty of Economics, Belgrade Igor Marić, IAUS, Belgrade Darko Marušić, Belgrade Nada Milašin, Belgrade Saša Milijić, IAUS, Belgrade Zorica Nedović Budić - University College Dublin, School of Geography, Planning and Environmental Policy, Dublin Marija Nikolić, Belgrade Vladimir Papić, Belgrade Ratko Ristić, University of Belgrade, Faculty of Forestry, Belgrade Nenad Spasić, Belgrade Božidar Stojanović, Belgrade Borislav Stojkov, Belgrade Dragutin Tošić, University of Belgrade, Faculty of Geography, Belgrade Miodrag Vujošević, IAUS, Belgrade Slavka Zeković, IAUS, Belgrade

REVIEWERS

Milica Bajić-Brković, Ljiljana Blagojević, Ružica Bogdanović, Tijana Crnčević, Jasminka Cvejić, Dragana Ćorović, Vladimir Depolo, Miriana Branka Dimitrijević, Branislav Devetaković Đorđević, Dejan Đorđević, Pietro Elisei, Miodrag Ferenčak, Dejan Filipović, Maroš Finka. Panagiotis Getimis, Rudolf Giffinger, Evelvn Gustedt, Miroljub Hadžić, Aleksandar Ivančić, Edvard Jakopin, Johann Jessen, Milica Jovanović Popović, Boško Josimović, Grigoris Kafkalas, Angelos Kotios, Aleksandra Krstić, Nikola Krunić, Nađa Kurtović Folić, Marija Maksin, Božidar Manić, Tamara Maričić, Igor Marić, Saša Milijić, Predrag Milošević, Mohmmed Muslim Sheikh, Zorica Nedović-Budić, Marina Nenković-Riznić, Ana Niković, Marijana Pantić, Ksenija Petovar, Jasna Petrić, Snežana Petrović, Mila Pucar, Ratko Ristić, Ljubodrag Savić, Wilfried Schonbaeck, Alexander D. Slaev, Milenko Stanković, Božidar Stojanović, Borislav Stojkov, Aleksandra Stupar, Paolo Tomasella, Ivan Tosics, Branka Tošić, Dragutin Tošić, Dobrivoje Tošković, Miodrag Vujošević, Nader Zali, Alma Zavodnik Lamovšek, Slavka Zeković, Jelena Živanović Miliković

EDITORS

Miodrag Vujošević Saša Milijić

COVER PAGE DESIGN Tanja Bajić

COMPUTER-READY DESIGN Jelena Stevanović Stojanović

FINANCIAL SUPPORT

Ministry of Education, Science and Tehnological Development of the Republic of Serbia

NUMBER OF COPIES: 300

Printed by IAUS, Belgrade

Copyright © May 2013 Institute of Architecture and Urban & Spatial Planning of Serbia



INSTITUT ZA ARHITEKTURU I URBANIZAM SRBIJE INSTITUTE OF ARCHITECTURE AND URBAN & SPATIAL PLANNING OF SERBIA

REGIONAL DEVELOPMENT, SPATIAL PLANNING AND STRATEGIC GOVERNANCE

Conference is supported by

Ministry of Education, Science and Tehnological Development of the Republic of Serbia International Society of City and Regional Planners (ISOCARP) Regional Science Association International (RSAI)

Conference Scientific Board

- Miodrag Vujošević, Scientific Advisor and Chairman of the Scientific Council of IAUS, IAUS, Belgrade, Serbia, Chairman of the Scientific Committee
- Jasna Petrić, Senior Research Fellow, IAUS, Belgrade, Serbia, Deputy Chairman of the Scientific Committee Rachelle Alterman, Full Professor, Faculty of Architecture and Town Planning Technion - Israel Institute of Technology, Israel
- Fernando Brandão Alves, Associate Professor, Director of Planning Laboratory DEC FEUP, Faculty of Engineering, University of Porto, Portugal

Bálint Bachman, Dean, Pollack Mihály Faculty of Engineering, University of Pécs, Hungary

Milica Bajić-Brković, Full Professor, Faculty of Architecture of the University of Belgrade, Serbia

Ljiljana Blagojević, Associate Professor, Faculty of Architecture of the University of Belgrade, Serbia

Cornelia Aida Bulucea, Associate Professor, Electrical Machines and Environmental Engineering Department, Faculty of Electromechanical and Environmental Engineering University of Craiova, Romania

Tijana Crnčević, Research Associate, IAUS, Belgrade, Serbia

Branka Dimitrijević, Director, CIC Start Online (a joint initiative of seven Scottish universities), Glasgow Caledonian University, UK

Dejan Filipović, Full Professor, Faculty of Geography of the University of Belgrade, Serbia

Maroš Finka, Professor, Department of Spatial Planning and Management, Slovak University of Technology in Bratislava, Slovakia

Panagiotis Getimis, Professor, Panteion University of Political and Social Sciences, Athens, Department of Economic and Regional Development, Greece, and Visiting Professor at the University of Darmstadt, Germany

- Rudolf Giffinger, Professor of Regional Science, Department of Spatial Development, Infrastructure and Environmental Planning, Vienna University of Technology, Austria
- Evelyn Gustedt, Academy for Spatial Research and Planning (ARL), Hannover, Germany

Miroljub Hadžić, Full Professor, Faculty of Business, Singidunum University, Belgrade, Serbia

Aleksandar Ivančić, Chief Technology Officer, Barcelona Strategic Urban Systems, Spain

Johann Jessen, Professor, Institute of Urban Planning and Urban Design, University of Stuttgart, Germany Boško Josimović, Research Associate, IAUS, Belgrade, Serbia

Grigoris Kafkalas, Professor, Spatial Development and Research Unit-SDRU, Aristotle University of Thessaloniki, Greece

Marija Maksin, Full Professor, Department for Tourism and Hotel Management of the Singidunum University, Belgrade, Serbia

Igor Marić, Senior Scientific Associate, Director, IAUS, Belgrade, Serbia

Saša Milijić, Senior Scientific Associate, Assistant Director, IAUS, Belgrade, Serbia

Bernhard Müller, Professor, Director, Leibniz Institute of Ecological Urban and Regional Development, Dresden, Germany

- **Zorica Nedović-Budić**, Professor, Head of School, UCD School of Geography, Planning & Environmental Policy, Dublin, Ireland
- Geoffrey Payne, Professor, Geoffrey Payne and Associates (GPA), London, UK

Ksenija Petovar, Full Professor in retirement, Faculty of Architecture and Faculty of Geography of the University of Belgrade, Serbia

- Renata Pindžo, Assistant Professor, Faculty of Economics, Finance and Administration (FEFA), Singidunum University, Serbia
- Mila Pucar, Scientific Advisor, IAUS, Belgrade, Serbia
- Ratko Ristić, Full Professor, Faculty of Forestry of the University of Belgrade, Serbia

Marina Nenković Riznić, Research Associate, IAUS, Belgrade, Serbia

Mauro Salvemini, Professor, Sapienza University of Rome, Italy

Aleksandar Slaev, Associate Professor, Varna Free University, Bulgaria

Nenad Spasić, Scientific Advisor in retirement, IAUS, Belgrade, Serbia

Milenko Stanković, Full Professor, Faculty of Architecture and Civil Engineering of the University of Banja Luka, Republic of Srpska

Borislav Stojkov, Full Professor in retirement, Faculty of Geography of the University of Belgrade, Republic Agency for Spatial Planning of the Republicof Serbia, Serbia

Jean-Claude Thill, Knight Distinguished Professor, Dept. of Geography and Earth Sciences, University of North Carolina at Charlotte, USA

Paolo Tomasella, Expert for Sustainable Buildings, Regional Centre for Cataloguing of Cultural Heritage of Friuli Venice Giulia, Italy

Iván Tosics, Principal, Managing Director, Metropolitan Research Institute, Budapest, Hungary Dragutin Tošić, Full Professor, Faculty of Geography of the University of Belgrade, Belgrade, Serbia

Dobrivoje Tošković, Scientific Advisor in retirement, IAUS, Belgrade, Serbia

Alma Zavodnik Lamovšek, Assistant Professor, Faculty of Civil and Geodetic Engineering, University of Ljubljana, Slovenia

Slavka Zeković, Scientific Advisor, IAUS, Belgrade, Serbia

Organisation Committee

Igor Marić, IAUS, Belgrade, Chairman of the Organizational Committee and Coordinator of key activities in the preparation of the Conference

Mila Pucar, IAUS, Belgrade, Deputy Chairman of the Organizational Committee

Tanja Bajić, IAUS, Belgrade

Jelena Basarić, IAUS, Belgrade

Tijana Crnčević, IAUS, Belgrade

Mirjana Devetaković, Faculty of Architecture of the University of Belgrade, Belgrade

Omiljena Dželebdžić, IAUS, Belgrade

Boško Josimović, IAUS, Belgrade

Nikola Krunić, IAUS, Belgrade

Tamara Maričić, IAUS, Belgrade

Saša Milijić, IAUS, Belgrade

Milena Milinković, IAUS, Belgrade

Marina Nenković-Riznić, IAUS, Belgrade

Jasna Petrić, IAUS, Belgrade

Miodrag Vujošević, IAUS, Belgrade

Jelena Živanović Miljković, IAUS, Belgrade

Venue

Chamber of Commerce and Industry of Serbia Resavska street 13-15, Belgrade, Serbia

SESSION A

-

Miodrag Vujošević and Slavka Zeković RENEWAL OF STRATEGIC RESEARCH, THINKING AND GOVERNANCE IN SPATIAL DEVELOPMENT OF SERBIA: MID-TERM PRIORITIES1	3
Marija Maksin, Saša Milijić and Nikola Krunić REGIONAL SPATIAL PLANNING IN SERBIA IN THE CONTEXT OF DYNAMIC CHANGES IN REGIONAL SPATIAL PLANNING IN THE EU4	13
Jenny Atmanagara, Philip Crowe, Karen Foley and Johann Jessen MUNICIPALITIES AND RESILIENCE: STRATEGIC GOVERNANCE AND BUILDING COMMUNITY CAPITAL IN AN UNCERTAIN FUTURE6	59
Janis Balodis BORDERLAND DEVELOPMENT POLICY COMPARISON BETWEEN CENTRAL EUROPE AND BALKAN REGION COUNTRIES8	33
Enaya Banna-Jeries and Arza Churchman PROCEDURAL JUSTICE: TOWARDS NEW APPROACHES TO PUBLIC PARTICIPATION IN DECISION MAKING PROCESSES9	96
Cristina E. Ciocoiu INFORMATION TECHNOLOGY SYSTEMS AND THE EUROPEAN UNION REGIONAL DEVELOPMENT POLICY: PAST, PRESENT AND WHAT THE FUTURE HAS IN STORE	08
Marija Cvetinović and Jean-Claude Bolay HOW TO TECHNOLOGIZE URBAN PLANNING PROCEDURES IN ORDER TO BOOST URBAN DEVELOPMENT11	19
Jeremias Herberg EDUCATION FOR SUSTAINABLE DEVELOPMENT IN LEARNING REGIONS - AN INTERDISCIPLINARY CHALLENGE14	40
Milutin Miljuš and Milica Vujošević RELATION TOWARDS BROWNFIELD SITES IN THE URBAN PLANNING STRATEGIES	50
Milica Pajkić, Marija Martinović and Mladen Pešić ARCHITECTURAL POLICY OF REPUBLIC OF SERBIA16	50
Cocheci Radu-Matei URBAN SPRAWL IN THE BRASOV METROPOLITAN AREA, ROMANIA – ENVIRONMENTAL IMPACT ASSESSMENT AND SOLUTIONS FOR A SUSTAINABLE METROPOLITAN DEVELOPMENT	76
Sara Reimann REVISITING COMMIN - THE ONLINE-DATABASE ON EUROPEAN SPATIAL PLANNING SYSTEMS AS AN EXAMPLE FOR THE LONG-TERM DEVELOPMENT OF PROCESS-ORIENTED INNOVATIONS	38

Renzo Riboldazzi URBAN SPRAWL IN ITALY – ISSUES, CAUSES AND LAND POLICIES WITH A SPECIAL FOCUS ON THE MILAN AND LOMBARDY AREAS204
Alcestis P. Rodi BEYOND COMPACTNESS: TRANSITIONS TOWARDS SUSTAINABLE NEIGHBOURHOODS OF PERI-URBAN ATHENS215
Nataša Živaljević Luxor and Petar Mitković REGIONAL ACTIONS TO PROTECT THE ACCESSIBILITY RIGHT IN ACCORDANCE WITH EUROPEAN LEGISLATION244
SESSION B
Tamara Maričić, Jasna Petrić and Boško Josimović SOCIALIST LEGACY AND SOME CURRENT ISSUES OF ENVIRONMENT PROTECTION IN A EUROPEAN TRANSITIONAL SOCIETY: SERBIAN EXAMPLE256
Vesna Popović and Jelena Živanović Miljković KEY ISSUES OF LAND POLICY IN SERBIA IN THE CONTEXT OF SPATIAL DEVELOPMENT - CASE STUDY OF DANUBE BASIN AREA
Stevan Stanković and Jelena Basarić IDENTIFICATION OF TOURISM DESTINATIONS AND THEIR POTENTIALS IN THE ĐERDAP NATIONAL PARK298
Sofija Adžić THE INFLUENCE STRUCTURING OF PRODUCTION – ORGANIZATIONAL SYSTEM ON REGIONAL DEVELOPMENT – CASE OF SERBIA
Sónia Alves EVALUATION AND EVALUATING THE COMMUNITY INITIATIVE "URBAN"323
Goran M. Babić and Aleksandar Videnović SERBIAN AND BULGARIAN VILLAGE AS A JOINT TOURISM BRAND OF "STARA PLANINA" MOUNTAIN341
Iwona Cieślak, Małgorzata Gerus – Gościewska and Karol Szuniewicz THE APPLICATION OF GENETIC ALGOTIRHMS AS A TOOL FOR SUPPORTING THE PROCESSES OF ANALYSIS AND PREDICTING URBAN DEVELOPMENT350
Marko Filipović, Marijana Pantić and Jelena Živanović Miljković URBAN-RURAL FUNCTIONS AND RELATIONSHIPS AT THE REGIONAL LEVEL - EXAMPLE OF THE CITY OF VALJEVO, MIONICA AND OSEČINA MUNICIPALITY360
Caterina Gallizioli RELATIONS DESIGN SPACES: VILLORESI CANAL AS OPPORTUNITY OF REDEVELOPMENT AND RECONNECTION OF OPEN PUBLIC SPACES
Fernando M. García Martín A METHODOLOGY TO STUDY THE RELATIONSHIP BETWEEN URBAN ACTIVITIES AND MORPHOLOGY IN THE CASE OF A TWENTIETH CENTURY SUBURB IN MADRID (SPAIN)

Irina Grcheva
THE IMPACT OF COPY-PASTE PLANNING: THE CASE OF THE STRATEGY FOR REGIONAL DEVELOPMENT OF REPUBLIC OF MACEDONIA 2009-2019401
Miroljub Hadžić and Slavka Zeković EFFECTS OF THE PROCESS OF DEINDUSTRIALISATION AND THE CONCEPT OF A REINDUSTRIALISATION STRATEGY OF SERBIA410
Dimitrios Kyrkilis and Simeon Semasis THE ROLE OF AGRICULTURE IN ECONOMIC GROWTH AND REGIONAL DEVELOPMENT IN GREECE
Aleksandar Lugonja SUSTAINABLE RURAL DEVELOPMENT IN THE MOUNTAIN AREAS OF BOSNIA AND HERZEGOVINA439
Dijana Milašinović Marić MODERN ARCHITECTURE AND ITS SOCIAL AND REGIONAL ASPECTS AS TOOLS FOR MAKING STRATEGY FOR THE PRESENTATION OF CULTURAL AND HISTORICAL HERITAGE OF SERBIA449
Tatjana Mrđenović and Danijela Milovanović Rodić TRAININGS AS A TOOL FOR CHANGE IN URBAN REGENERATION PRACTICE460
Valentin Nemes THE ROLE OF SMALL TOWNS IN REGIONAL AND RURAL DEVELOPMENT IN ROMANIA
Marija Nevenić FUNCTIONAL URBAN REGION-THE INSTRUMENT OF POLYCENTRIC SPATIAL DEVELOPMENT OF SERBIA479
Dragana Nikolić PROBLEMS IN THE IMPLEMENTATION OF PLANNING DOCUMENTS IN SERBIA487
Peter Nikolov A SURVEY OF BULGARIAN (NATIONAL) PLANNING AND REGULATION ACTS AND DOCUMENTS CONCERNING URBAN SPRAWL
Ana Perić INSTITUTIONAL COLLABORATION AS THE PILLAR OF SUSTAINABLE BROWNFIELD REGENERATION IN THE DANUBE MACRO-REGION
Rastko Petrović, Miloš Marjanović, Uroš Đurić, Vladimir Šušić, Biljana Abolmasov and Snežana Zečević STATISTICAL APPROACH IN LAND-USE SUITABILITY ANALYSIS OF THE BELGRADE CITY SUBURBS
Renata Pindžo, Goran Petković and Ana Vjetrov REVITALIZATION OF THE GOLUBAC FORTRESS IN ORDER TO ENSURE SUSTAINABLE USE OF THE NATURAL AND CULTURAL RESOURCES IN THE FUNCTION OF SOCIO- ECONOMIC VALORIZATION
Marcel Pleijte REGIONAL DEVELOPMENT BASED ON DIFFERENT TYPES OF VALUE CREATION AND BUSINESS MODELS

Miodrag Ralević MONITORING IN THE FUNCTION OF OPEN (FLEXIBLE) PLANNING	554
Johann Rathke and Norbert Weber THE ROLE OF FORESTRY IN TRANSBORDER GOVERNANCE PROCESSES	567
Juan Luis de las Rivas Sanz and Mario Paris STRENGTHENING THE TERRITORIAL POSITION OF VALLADOLID THROUGH PLANNING STRATEGIES: NETWORKS, PATTERNS, CENTRALITIES	578
Ana Ruiz LOST CENTRALITY IN THE STRATEGIC PLANNING OF THE VALLADOLID REGION, SPAIN	591
Mileva Samardžić-Petrović, Branislav Bajat and Miloš Kovačević THE APPLICATION OF DIFFERENT KAPPA STATISTICS INDICES IN THE ASSESSMENT OF SIMILARITY BETWEEN PLANNED AND ACTUAL LAND USE MAPS	605
David Schnée A TRANSPORT-URBANISM STRATEGY BASED ON A NEW APPROACH OF CENTRALITY: AREAS OF MULTI-COMMUNE COHESION APPLIED TO THE GIRONDE'S COUNTY	518
Júlia Schuchmann NEW TRENDS OF SUBURBANIZATION PROCESSES IN THE BUDAPEST METROPOLITAN REGION	634
Dušica Srbović and Vojkan Gajović DETERMINATION AND DELINEATION OF FUNCTIONAL URBAN AREAS IN SERBIA	649
Viktória Szirmai EMERGENCE OF A NEW URBAN DEVELOPMENT MODEL? TRANSITION AND GLOBALISATION IN THE HUNGARIAN NEW TOWNS AND THEIR REGIONS6	666
Paolo Tomasella HISTORIC PARKS AND GARDENS OF FRIULI VENEZIA GIULIA: CENSUS, CATALOGUING, PERSPECTIVE OF DEVELOPMENT IN THE REGIONAL SPATIAL PLANNING	677
Jacko A. van Ast TOWARDS INTERACTIVE FLOOD GOVERNANCE: CHANGING APPROACHES IN DUTCH FLOOD POLICY	685
Zsuzsanna Váradi and Levente Halász POTENTIALS, CONSTRAINTS AND CONFLICTS BETWEEN KAZINCBARCIKA AND GYÖNGYÖS, A HUNGARIAN NEW AND HISTORICAL TOWN AND THEIR SURROUNDINGS	698
Chengzhi Yin and Dongfeng Yang ANALYSIS OF THE DEVELOPMENT REGULATION IN CHINESE REGULATORY PLANNING TOWARDS THE MAIN FUNCTION ZONING STRATEGY	714
Zora Živanović and Dragica Gatarić INNER URBAN AREA OF BELGRADE	725

SESSION C

Jelena Basarić and Jelena Stevanović Stojanović ENHANCEMENT IN TOURISM AND PROTECTION OF THE LOWER DANUBE BASIN TOURISM AREA	738
Nikolaos Gavanas and Magda Pitsiava-Latinopoulou METHODOLOGY FOR THE DEVELOPMENT OF AN INTEGRATED TRANSPORT ACCESSIBILITY MODEL FOR THE WIDER BALKAN REGION	
Ana Mitić and Marija Martinović MONITORING INTERNATIONAL COOPERATION IN PAN-EUROPEAN TRANSPORTATION CORRIDOR 10	761
Miodrag Ralević, Sanja Simeunčević Radulović and Branislav Antonić DANUBE STRATEGY IN SERBIA: EDUCATION-BASED RESEARCH OF THE POTENTIALS OF SERBIAN TOWNS ON THE DANUBE	777
Marius Voica, Vasile Meita and Elena Stancu DANUBE AREA SPATIAL INTEGRATION BY STIMULATING THE ROMANIAN PORT CITIES REGENERATION	791
SESSION D	
Omiljena Dželebdžić, Dragana Bazik and Tijana Crnčević VULNERABILITY OF NATURAL AND CULTURAL HERITAGE IN RELATION TO CLIMATE CHANGE - NEW CHALLENGE FOR SPATIAL AND URBAN PLANNING	808
Igor Marić, Ana Niković and Božidar Manić ENHANCEMENT OF URBAN STRUCTURE WITH THE AIM OF REDUCING THE IMPACTS OF CLIMATE CHANGE ON THE EXAMPLE OF BELGRADE	823
Marina Nenković-Riznić, Milena Stojković and Mila Pucar KEY ISSUES OF ENVIRONMENTALLY SUSTAINABLE URBAN AND SPATIAL DEVELOPMENT UNDER CLIMATE CHANGE CONDITIONS	852
Dobrivoje Tošković, Branislava Kovačević and Tanja Bajić SUSTAINABLE SPATIAL DEVELOPMENT UNDER THE CONDITIONS OF DRY, HUMID AND MIXED CLIMATE ON THE EXAMPLES OF SOME TROPICAL COUNTRIES	871
Francesco Bonsinetto, Enzo Falco and Giuseppe Modica REGIONS IN TRANSITION TO A LOW CARBON ECONOMY: SOME FINDINGS FROM ESPON SIESTA PROJECT	893
Matija Brković and Višnja Sretović SMART SOLUTIONS FOR URBAN DEVELOPMENT: POTENTIAL FOR APPLICATION IN SERBIA	
Liu Chengcheng, Sun Ling, Lu Li, An Shufang, Liu Shengli and Shi Huiling IMPROVING ADAPTABILITY OF CLIMATE CHANGE – URBAN ECOLOGICAL DEVELOPMENT STRATEGY	920

Mirjana Devetaković and Milan Radojević KNOWLEDGE ON CLIMATE CHANGES IN THE SEE REGION – INTEGRATION IN THE KNOWLEDGE BASE SUPPORTING THE PROJECT TR36035	926
Aleksandra Đukić and Milena Vukmirović IMPROVING THE PEDESTRIAN AND BICYCLING NETWORKS TOWARD CLIMAT FRIENDLY URBAN ENVIRONMENT. CASE STUDY: NEW BELGRADE	
Darko Jaramaz, Veljko Perović, Snežana Belanović, Elmira Saljnikov, Dragan Čakmak, Vesna Mrvić and Ljubomir Životić THE ESA SENTINEL-2 MISSION VEGETATION VARIABLES FOR REMOTE SENSING OF PLANT MONITORING	950
Milica Jovanović Popović, Dušan Ignjatović and Nataša Ćuković Ignjatović RESIDENTIAL BUILDINGS TYPOLOGY IN SERBIA AND STRATEGIC ASPECTS OF SUSTAINABLE DEVELOPMENT	962
Ahmed Khaled Ahmed Elewa and Mahmoud Yousef M. Ghoneem A METHODOLOGY FOR MITIGATING THE EFFECTS OF THE MICROCLIMATE CHANGES RELATED TO THE URBANIZATION INSIDE DEVELOPING COUNTRIES MAIN CITIES "CAIRO AS A CASE STUDY"	
Nađa Kurtović Folić and Mirjana Sladić STRATEGY FOR PROTECTION OF CULTURAL HERITAGE EXPOSED TO THE NATURAL AND MAN-MADE ACTIVITY DISASTERS IN SERBIA	990
Marija Maruna CLIMATE CHANGE ADAPTATION STRATEGIES: URBAN PLANNING IN POST-SOCIALIST TRANSITION COUNTRIES IN BETWEEN VALUES AND INTERESTS	.1007
Miloš Mihajlović RIVER FLOODS IN THE URBAN AREA, RESULT OF CHANGING CLIMATE - OBSERVATIONS	.1018
Mira Milaković and Milena Vukmirović ANALYSING THE QUALITIES OF BEING ON FOOT: COMPARATIVE PILOT STUDY IN VRAČAR AND NEW BELGRADE	.1025
Mirjana Miletić MEASURES AIMED AT IMPROVING THE ENERGY EFFICIENCY OF STATE PROTECTED BUILDINGS APPLYING INNOVATIVE MATERIALS ON BUILDING FRONTS	.1038
Ana Mitić SMART ENERGY REGIONS AS A SUSTAINABLE DEVELOPMENT STRATEGY UNDER CLIMATE CHANGE CONDITIONS	.1048
Miloš Nedić, Stefan Spasojević and Ana Radivojević TREATMENT OF CONSTRUCTION WASTE IN SERBIA AND THE LIFE CYCLE OF BUILDINGS	.1057
Ana Nikezić and Nataša Janković (RE)CREATING URBAN LANDSCAPE: NEW BELGRADE RIVERFRONT	.1070

Ksenija Pantović SUSTAINABILITY OF TEMPORARY STRUCTURE MODELS DESIGNED FOR HOUSING	1081
Ksenija Pantović and Vladimir Parežanin SUSTAINABLE TECHNOLOGY AESTHETICS	1087
Snežana M. Petrović and Mila Pucar INDICATORS OF SPATIAL SUSTAINABLE DEVELOPMENT AND CRITERIA OF LEED ND CERTIFICATION	1094
Elona Pojani and Perseta Grabova THE RISK OF NATURAL DISASTERS IN THE ECONOMY: THE CASE OF ALBANIA	1104
Ivan Simić and Tanja Bajić GREEN AND BLUE SPACES: INTEGRAL URBAN DESIGN AS A TOOLKIT FOR CLIMATE CHANGE ADAPTATION IN THE CASE OF SMALLER SETTLEMENTS IN VOJVODINA REGION	1116
Višnja Sretović and Matija Brković CONTEMPORARY APPROACH TO STORMWATER MANAGEMENT: POTENTIAL FOR APPLICATION IN SERBIA	1126
Milena Stojković, Dimitra Kyrkou and Boris Žerjav SUSTAINABILITY ASSESSMENT SYSTEMS – THE ISSUE OF SCALE IN SUSTAINABLE DESIGN	1144
Svetlana Vrećić and Branko AJ Turnšek ANALYSIS OF EXISTING CAPACITIES AND DEVELOPMENTAL NEEDS OF INDOOR SPORT FACILITIES IN THE AREA OF THE CITY OF NIŠ	1158

SUSTAINABLE SPATIAL DEVELOPMENT UNDER THE CONDITIONS OF DRY, HUMID AND MIXED CLIMATE ON THE EXAMPLES OF SOME TROPICAL COUNTRIES

Dobrivoje Tošković¹, Branislava Kovačević¹ and Tanja Bajić¹

¹ Institute of Architecture and Urban & Spatial Planning of Serbia, Belgrade, Serbia e-mails: tosko@iaus.ac.rs; kovacevicbrankica@yahoo.com; tanja@iaus.ac.rs

1. INTRODUCTION

The towns of tropical countries (dry, humid and mixed climate) are characterized by the framework of the everyday living which is more connected to other specific features of space – its bio-climatic factors which are being related throughout the world as a function of the Geographic Latitude and the difference between large regional spaces, depending on climate.

A common characteristic of these towns is, sometimes, an inventive system of adaptation which is directed by the essential and natural boundary conditions manifested through certain season's rhythms. Various types of rhythms have different effects on the man-made environment, be it in terms of a spatial organization of settlements or physiognomy of these settlements. Strabo, describing the environment of the North Africa of ancient times, wrote: "it resembles the leopard skin – her settled territories are spread over the yellowish waterless desert, as dark spots". (Strabo, as cited in Tošković, 1980)

Indeed, the space in these regions, in its synthetic form and throughout its spacious dimensions, heat, sand storms, and shortage of drinking water – represents, also today, a unique determinant directing the structure and form of these towns, architecture, and shaping of open spaces and so affects the behavior of their people, too. (Tošković, 1980)

In the already mentioned study on Libya, the author, with regard to these conditions, wrote:

"Arabic model of the closed, cellular or "patio" pattern of the urban anatomy, created against send storms, next to the provision of shade and coolness along the distance of the communications, was a direct answer on the difficulty of the housing in Libya" (ibid.).

Certain occurrences in the space can unwillingly challenge the changes in man's actions – and these to disturb the previously established rhythms, and so, establish a new system of physical relations. This is particularly occurring in those regions where a few rainless years bring food shortages and hunger, pushing population to migrate into new spaces, where some kind of equilibrium between man and nature existed until then. But, with the new demographic pressure, when this exceeds a certain quantitative threshold, previously established balance becomes disturbed. The final result is another eco-system, i.e. the system of "urban village" in Africa, for example, although all spontaneous settlements in developing countries fall into this category. The consequences of this situation manifest themselves in an increasing accumulation of waste and germs, which, as such, bring the danger of creating new ecological conditions with negative effects on people. This is, at least, a gloomy image supporting the assessment of all things separating the living environment of "underdeveloped" from the environment of the "developed". (Žorž, 1979)

So, space in its general meaning, and expressed through the season's rhythms, gives a special emphasis to the everyday life of these people, related directly to the daily and periodic reality of the natural environment in all countries of agricultural civilization (ibid.).

There from, the social life is strongly coordinated with seasonal changes, but it is also characterized by the system of adaptation. In other words, in this situation there is an interaction between the individual and his surroundings, when the man's actions are formed into coherent wholes. This process of assimilation, i.e. the reaction of organism to surrounding things, and "accommodation" representing the opposite state, has been, from the psychological aspect, described by Piaget in the following way:

"The mental assimilation is, from there, certain incorporation of objects into the patterns of behavior" and, from there, the "adaptation" is a state of "the balance between assimilation and accommodation" (Piaget, 1950).

The system of adaptation implies essential empirical understanding of the environment as such and changeability of its elements, for a short and long time, as a balancing of the promoting, productive, actions to the imperatives of the environment, in accordance with the technical means the society developed. As it was demonstrated earlier, the Mediterranean civilization, even from the ancient era, shows excellent examples of adaptation of man to his natural surroundings, what was later further supplemented by Arabs through new forms.

But, this can't be said for tropical regions, what was the subject of a study made by UN experts who, with regard to the specific situation, in their report "Climate and Design of House", stated:

"It is considered that fatigue from climate is one of the main reasons for a slow progress of the technological and economic development among some of the nations in tropical zone...In comparison to the people of the north hemisphere, the inhabitants of the tropical zone have shown little initiative to improve the earth where they have been born in" (UN, op.cit.).

So, a rapid growth of towns, especially of "urban villages" in Africa, calls for another relationship towards this – a new ecological environment. A new urban thinking is called for, which should deal with the establishment of a new equilibrium between the way of living under new conditions of very high population density and climatic requirements.

2. SUSTAINABILITY OF SPATIAL DEVELOPMENT, MAN AND CLIMATE

How climate affects the man, his body, can be seen from the opinion of a well known French physiologist Claude Bernard who says:

"A happy and healthy man's life is possible only so long as the temperature in his body is held constant within narrow limits" (Bernard, 1965).

Taking into account this opinion, brought into a connection with the assumption that metabolism in the man's body tends to produce a surplus of heat, and that the body must be released from that surplus of heat, it is understandable how much more difficult it is to achieve this in zones characterized by hot climate, i.e. in tropical zones. That the physiological rhythm of work, fatigue and rest is under the influence of body temperature, was also considered by the UN experts, who stated:

"Fatigue is being accumulated, while the efficiency in performing the mental and physical tasks is falling...nor acclimatization, nor adaptation can completely overcome unsuitability of an unpleasant climate...however, it is possible to provide a release from the climatic stress by a well-designed building" (UN, op.cit.).

Thus, climate must be taken into account in making conceptualization of a design as a whole, through its elements: floor, orientation of buildings, shaping, character of structure, space to be encompassed and finally, but nothing less in its importance, the space between buildings (Olgyay, 1963), while, for example, the Mediterranean-desert climate calls for the so-called "group-project" characterized by a courtyard in the core of the house, and in tropical zones, the concept is reversed: more open space between houses providing breeze.

As an example supporting the abovementioned, Geoffrey Bawa, not well known in our environment, was the Sri Lanka's most influential architect and South Asia's leading guru of unique style, who named the tropical architecture. His work is distinctive by an outstanding aesthetic sensitivity to the site and context, especially to peculiar climatic conditions and demands. Although he started to engage in architecture late, in the age of 38, soon he became noted by his inventiveness in forming new canons and prototypes of modern architecture, based on the traditional knowledge and perfectly fitted in local surrounding. Bawa created sustainable architecture even before the term started to be used and his masterpieces broke down the barrier between inside and outside space, design of the interior and landscaping, reducing the building to a series of scenic spaces separated by courtyards and gardens (Danilović-Hristić, 2012).

2.1. The Four Case Studies

2.1.1. Libya

Libya, with her scattered settlements as points over a waterless desert, resembles a leopard skin. So, generally, Libya could be divided into the four climatic zones as follows: (Tošković, 1980, op.cit.) (Figure 1)

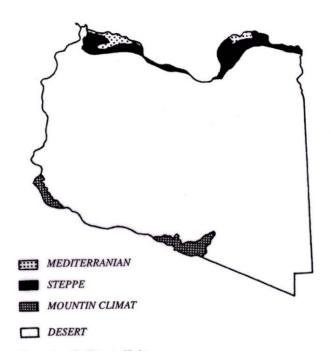


Figure 1. Climate of Libya

- a) MEDITERANEAN-SUB-TROPICAL zone is characterized by a mean annual rainfall of 100-600mm with a mean annual relative humidity of 60-80% and a mean temperature in July of 22-28°C, while a mean annual sunshine duration of 7-9 hours a day.
- b) STEPPE zone having a mean annual rainfall of 50-100mm, a mean annual relative humidity of 50-60% and mean temperature in July of 24-28°C.
- c) NON-CLASSIFIED MOUNTAIN CLIMATE
- d) DESERT whose climate is characterized by a mean annual rainfall of 0-20mm, while a mean relative humidity is 30-40%.

For farmers, the greatest inconvenience of the climate in Tripolitania is its nonpredictability. In Tripolitania, there is no mountain of Atlas (in Algeria) to act as a barrier between desert and coast, so that the winter in the northern part is a special a cause for worry. A typical effect from this atmospheric instability is "ghibli", the southern desert wind that could blow in every season, often causing great damages to agriculture, vineyards and oliveyards. The Fezzan and oases of the Libyan Desert are dependent mainly on the underground water deposits. (Figure 3).

Territories having the highest rainfall in Tripolitania are the coastal belt between Sabrata and Misrata and the eastern-mountain part between Yefren and sea coast (Figure 2). The coastal belt has another advantage –considerable underground water deposits which enable keeping quite a developed urban civilization, while the eastern-mountain belt enables a relatively large population through an engagement in the olive cultivation. Towards the West, from the line connecting Sabrata and Yefren, the country lies in an arid zone. However, there are also large mountain villages as Kabaw, Wazen, Qasr Al-Haj and the town of Nalut, where the rainfall amount is 0-20mm, and the mean relative humidity reaches 30-40%, while the mean temperature in July ranges between 30°C and 32°C

Figure 2. (left) Medium annual rainfall Figure 3. (right) Medium annual relative humidity

The hinterland of Jefara is a real desert. To the East of Misrata, the coast of the Sirt Bay is partly exposed to winds accompanied by rain from the eastern mountain belt, but also to southern winds. Meanwhile, a narrow belt along the coast from the valley of Bei El Chebir to the border of Cyrenaica receives enough rain to maintain the small number of seminomadic population.

Such climatic conditions left their stamp on the model of the settlements as can be seen from the correlation between settlements and rainfall both in Cyrenaica and Tripolitania (Figure 4).

On the other hand, at micro level, a Libyan house as in other Arab countries was shaped by its internal yard. That yard provided not only roof, but, also, a piece of outer space that was brought in. From it, you can see the sky often contrasting the monotonous surroundings with its blue color. Thus, these people brought in their intimate house space a piece of the blue sky, as well as freshness (Figure 5).

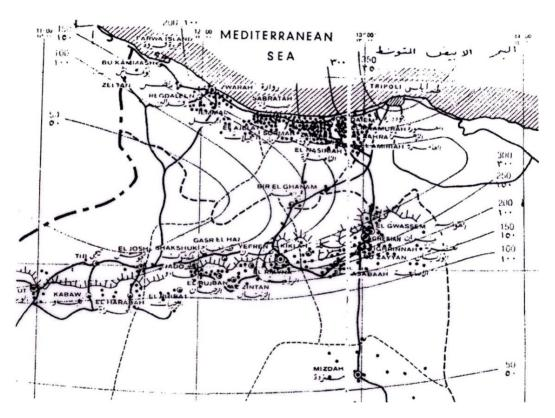


Figure 4. Tripolitania: Correlation between settlements and rainfall

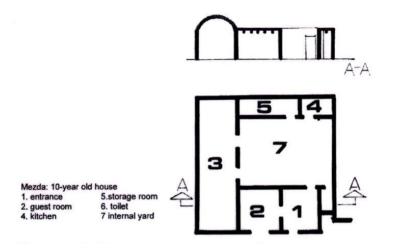


Figure 5. Mezda, example of a recent house

2.1.2. Abu Dhabi

The climate of the United Arab Emirates is relatively similar to the desert climate - hot and dry. It is characterized by hot summers and warm winters and an area with a high temperature difference between day and night. The average annual rainfall in the coastal area is less than 120 mm, but in some mountainous areas the annual rainfall often reaches 350 mm. During the late summer months, a humid south-eastern wind makes the coastal region especially unpleasant. The region is prone to occasional, violent dust storms, which can severely reduce visibility.¹

Abu Dhabi is the capital city of seven member emirates of the United Arab Emirates. Abu Dhabi is on the north-eastern part of the Arabian Peninsula and it lies on a T-shaped island jutting into the Persian Gulf from the central western coast. Abu Dhabi has a hot arid climate. The months of June through September are generally hot and humid with maximum temperatures averaging above 35°C. During this time, sandstorms occur intermittently, reducing visibility. The weather is cooler from November to March with average temperatures minimum of 10 °C. This period also sees dense fog on some days. The dry desert air and cooler evenings make it a traditional retreat from the intense summer heat and year-round humidity.²

Elements of the traditional Arab architecture in the United Arab Emirates were designed and built to respond effectively to local climate conditions and dynamically to people's social, cultural and religious requirements at their time. (Sidawi, 2012)

¹ http://en.wikipedia.org/wiki/Geography_of_the_United_Arab_Emirates (Accessed December, 2012)

² http://en.wikipedia.org/wiki/Abu Dhabi (Accessed December, 2012)

Climate had a major effect on the performance of the Arab traditional building architecture and its energy consumption in hot dry area. Lack of water and harsh climate of these areas forced people to build their houses with some strategies based on efficient energy consumption. These strategies and architectural solutions are categorized in three levels: a) macro scale, b) medium scale and, c) micro scale. (Taleghani, et al., 2010)

2.1.2.1. Macro climate responsive design strategies

- **Distance between buildings.** In the design of traditional houses in the hot and dry area there are several precautions taking against the hot climate. Distance between buildings develops a system of paths so that during the day, external high walls of houses provide usually shady areas in narrow streets and isolated corridors from sun radiation. Small-scale spaces provide vast access to shade.

- **Enclosed urban environment.** As a whole, the city structure resembles a fully enclosed form and from all directions prevents high velocity winds and sand storms to penetrate into the town. Meanwhile, the compacted nature of the buildings prevents the very high temperature of sun radiation to penetrate into the town.

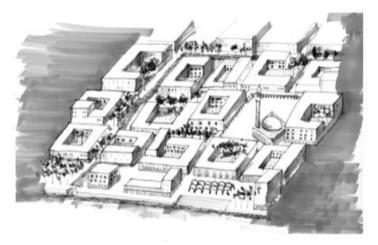


Figure 6. The new model of traditional Arab communities

The "patch" model (Figure 6) was planned for Mussafah District with large plots (1x1km) and very much resembles the traditional structure of Arab communities, the 'fareej' and 'kasbah' city (Quassabah). A 'fareej' is a traditional neighbourhood scheme. The courtyard-style homes are built on the edge of the plot in order to maximize the use of land and separate private space from public realm. Small paths, known as 'sikkak', strategically connect homes to each other within the neighbourhood, forming intimate public spaces known as 'barahaat', as well as larger gathering spaces known as 'meyadeen'. Together, these elements constitute and form the "fareej". (Bajić-Brković and Milaković, 2011)

- Narrow and irregular streets. The streets in towns are facing the direction of the wind. Surely, if streets were not narrow, more wind would have flown into streets and the moving sand of the desert and ferocious winds would have penetrated into the city districts.

2.1.2.2. Medium climate responsive design strategies

- **Building form.** In hot and dry climate, a courtyard house is the most preferred type of house. In order to minimize the area affected by the solar radiation, compact forms with courtyards are chosen. In courtyards, with the help of water and plants for evaporative cooling, the floor temperature can be minimized by high walls surrounding the courtyard making shaded areas, while open areas can be used during the day. Channels for water poured out from the pool are important elements for cooling.

- Self-efficiency in materials. The use of local materials to reduce energy expenditure will reduce the initial embodied energy, as well as the costs, especially transportation cost. In desert regions all the earth excavated during housing construction is used as a building material in the form of unbaked bricks and mud which strongly resist the incessant sun rays in the very warm summer months. Due to very hot temperatures, the building materials absorb heat from the sun and make it available later when the sun goes down.

- Optical and thermophysical properties of the building envelope. In hot and dry climate, by means of the high heat capacity of the traditional building envelope, the effect of the outside temperature is minimized and precautions against the solar radiation are: minimization of the area and number of windows, construction of windows at a high level to block the floor radiation, minimization of facade absorption by white or light colours, providing natural ventilation especially at night, constructing a part of the house into ground, which is to be always cooler than the outer ambient temperature in summer.

2.1.2.3. Micro climate responsive design strategies

- Atrium and Courtyard. A common natural ventilation and thus cooling technique in traditional houses of Arab countries is the use of courtyards. The courtyard was developed mainly in response to climatic requirements. For many centuries and to the present day the courtyard has been one of the most characteristic forms of residential architecture in warm climates. Courtyards are the heart of the dwelling spatially, socially, and environmentally. They also serve as temperature regulators, as a collector of cool air at night and a source of shade in the daytime. Thermal comfort is affected by several factors like building orientation, ventilation, and shadowing. (Noor, 1991) As central position in buildings, the courtyard can provide a relatively enclosed space and bring the airflow as convective natural ventilation in and around a building. The necessary light for different parts of houses would be provided through the central courtyard.

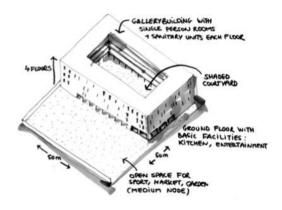
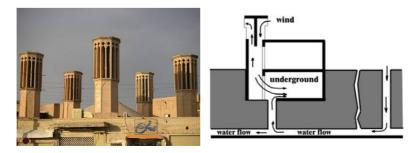


Figure 7. Suggested new model of house with regard to traditional Emirate courtyard house

- Eyvan and Revak. South and east oriented *Eyvans* (three side closed passageway in front of the rooms) are very cool and shady places for summer afternoons. The *Revak* semi open colonnade arranged in the courtyard always provides shady areas.

- Wind catcher (Air trap). Air trap was the specific feature of traditional Persian architecture in the majority of warm regions. In ancient times, the air trap functioned like the present modern air conditioning system. Air trap is like a chimney whose end is in the underground and the top is set over the roof. At the upper outlet many small openers or ducts are set. At the end of the air trap at the bottom, a pool is set whose water was provided by aqueducts. They are built to catch any hint of a passing breeze to channel all the way down to the rooms built in the basement where the family would mostly live in the hot summers. A wind catcher functions also as a stack effect aggregator of hot air. It creates a pressure gradient which allows less dense hot air to travel upwards and escape out the top, so temperature in such an environment can't drop below the nightly low temperature. (Figures 8 and 9)



Figures 8 and 9. Wind catcher

- Al Mashrabiyah. The architecture of Al Mashrabiyah has responded effectively to the Saudi Arabia's harsh, dry desert climate with great temperature extremes. A wooden screen provides shade and protection from the hot summer sun while allowing the cool air from the street to flow through. The wood itself absorbs the humidity from the air. The mashrabiya has four environmental functions (Sidawi, 2012): controlling the passage of light, controlling the air flow, reducing the temperature of the air current and increasing the humidity of the air.

2.1.2.4. Specificity of Abu Dhabi - combination of traditional and modern

Hyper dynamic development of cities like Abu Dhabi reflects two types of aspiration: to be ahead of global trends and at the same time to emphasize the respect for tradition. As the building industry in the UAE, particularly in Abu Dhabi Emirate, the issue of sustainability has not been taken into consideration despite representing a rich resource for architecture that is based on the use of certain features that are climate responsible in the traditional heritage. At present, architects of the UEA used to incorporate various elements of the Islamic historical buildings in their design work. They usually take into account only the form of elements that strips the meaning and function from its historical context and values. Modern buildings of Abu Dhabi use traditional elements that are detached from their historical, social, psychological, cultural context.

Modern building practices ignored the specific climate conditions and began to use excessive technology to shape the built environment. (Czastka, 1997) The traditional pattern has been forgotten with hyper-growing development. The structure of cities is being shaped by rectangular network of multilane roads. The modern multi-level buildings of rapid urbanization have not much to do with intimacy of the courtyard. The contemporary Emirates cities have large distances between residential zones connected with wide streets unfriendly for pedestrians. Other paradoxal example of neglecting the climate are shopping malls with aquariums and sharks, as well as the Mall of the Emirates with largest indoor ski slope in the world.

By comparing the total energy use, artificial lighting and cooling energy use per square meter per year for contemporary and traditional buildings, the study indicates that contemporary buildings in the UAE use almost six times more energy than traditional buildings. (AboulNaga et al., 1997)

2.1.3. India

As in the Northern India, during the winter period, there is a warm weather, and in the remaining part of a year, a mainly hot weather, hence India is usually treated as a tropical country. (Sing, 1979)

As a result of the influence of space, relief, and very hot temperature in the summer period, as well as a corresponding surface heating, an area of the low-air pressure is formed in the North-West India. In the winter period, that area is characteristic by coldness with weaker

anticyclones influencing the outward flow of air towards the Indian Ocean, while, in the summer, due to the low atmospheric pressure, the situation is reversed: winds come from the Indian Ocean.

With seasonal exchange of the atmospheric pressure regime in this country, monsoon winds change their direction. That seasonal exchange is also predetermined by other factors: the formation of high cyclones during the last week of May and beginning of June, over the Northern Part of Pakistan, which bring with them summer monsoons.

Mountain mass coverage along the direction of North-South forces backward one part of the atmospheric masses and so carry out the south-west monsoon straight towards the west. Also, Himalayas, lying along the east-west direction, prevent the penetration of summer monsoons towards the north and in that way limit its extension over the territory of India, thus directing the summer monsoons to the north-west, where the atmospheric pressure is very low in the summer period.

The Indian Peninsula, having a pointed form going towards the South, surrounded by the Bengal Bay on the East and the Arabic Bay on the West, is exposed to pleasant sea breeze blowing from the Indian Ocean (Figure 10).

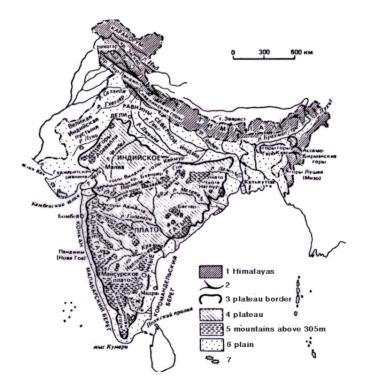


Figure 10. Relief of India

The summer season is a dominant one in this country, lasting from the middle of March to the middle of September. In this period, under the conditions of the anticyclone conveniences, the sky is without clouds, so that solar heat is very intensive. The first half of summer (up to the middle of June) is dry and warm. The second half of summer (up to the middle of September) is warm and humid. According to these characteristics, the summer in India is divided into two seasons: hot and dry, or pre-monsoon season, and warm and humid, or monsoon season.

The temperature during the hot and dry season in May is approximately the same throughout India (excluding the mountain areas) and reaches 32°C. In June, when monsoon season begins, the heat is somewhat lower in the Southern and Eastern India, so that in June, the North-Western India remains the only hot area where the mean June temperature reaches 35°C, while maximum temperature, exceeds 46°C in many places.

During the dry season when the ground surface is worm and the air is very humid, the, destructive thunderstorms occur over the most part of India. In Asam, Bengal and Orisa – these storms cause a lot of damage to cultivated areas, as well as to people. The rainfall is not evenly distributed all over India throughout the year. So, in the western part of Rajastan, annual rainfall is only 90mm, which makes it one of the driest regions of the world, while in Charapunji, the amount of rainfall reaches up to 10800mm. Annual amounts of rainfall increase with increasing altitude, going from the western to the eastern parts of the country. (Figure 11)

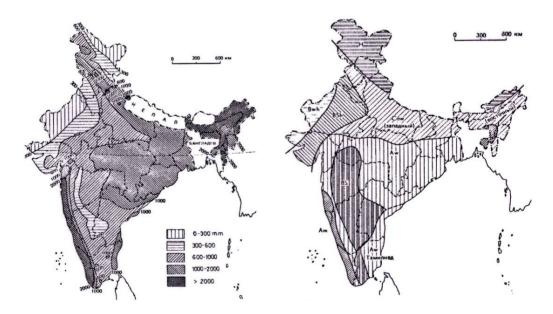


Figure 11. (left) Annual Rainfall Figure 12. (right) Climate regions

Climate regions of India consist of the four basic climate groups (A, B, C and H) which then could be subdivided into seven climate subgroups (Figure 12) as follows: (ibid)

GROUP A –HUMID TROPICAL CLIMATE

- Am Tropical monsoon climate, characterized by strong seasonal winds and a very short dry period
- Aw –Tropical humid and dry climate, or savanna climate characterized by a dry winter.

GROUP B – DRY TROPICAL CLIMATE

- Bs Tropical semi-arid (steppe) climate
- Bsh –Tropical and subtropical steppe climate where mean annual temperature exceeds 18°C
- BWh –Tropical and subtropical desert climate where mean annual temperature exceeds 18°C

GROUP C –HUMID SUBTROPICAL CLIMATE

• Caw – The humid subtropical climate with dry winter and hot summer reaching in a hot month a temperature higher than 22°C

GROUP D – MOUNTAINCLIMATE

In the Himalayan mass and in Karacorum, a drop in temperature of 0,6°C for every 100 meters of altitude, leads to a variety of climates.

In the context of sustainable development, attention is drawn only to those aspects of the biosphere creating suitable conditions for the development of favorable characteristics of soil and vegetation of settlements.

The characteristics of vegetation, on the spot, depend on temperature, amount of rainfall, land and activity of man.

As the climate in its essence is a tropical one, hence, throughout India in the territories of the 900 meters above sea level and less, the vegetation is also of tropical monsoon type. The variety of species and richness of vegetation mainly depend on the distribution of rainfall. The existing use of underground resources, as well as an uncontrolled cutting of forests, has led to degradation of vegetation cover. An example is the transformation of humid green forests into a dry savannah, and dry green forests into a semi-desert area.

The changes in soil cover have caused different negative phenomena (erosion, etc). These changes, under the influence of the specific rainfall distribution over different parts of the country, as well as, under the influence of different biological factors, have created a variety of vegetation: from grassy plains to evergreen forests. In magnificent Himalayas, extending directly from the warm tropical valleys to the highest areas of the world – the vegetation represents a set of various green belts, from a purely tropical to an Alps one (Figure 13).

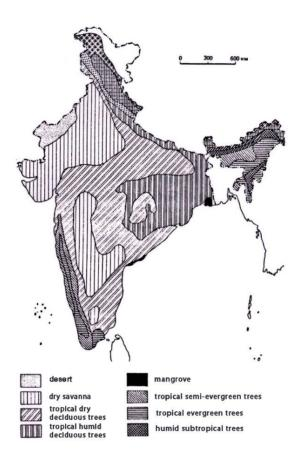


Figure 13. Vegetation cover

2.1.3. Tanzania

The climate in Tanzania is tightly related to its position. Its northern border is formed by Lake Victoria, western border by Lake Tanganyika and 800km of eastern border is formed by the Indian Ocean,. Along the eastern border, the coast is flat and ranges in width from 16 to 60km, across which the land rises to big central plateau of 1200 meters above sea level. Kilimanjaro, 5850m high, the highest African mountain is on the north-east side of the central plateau. To the north, the plateau descends towards the Lake Victoria, and to the west, the plateau descends towards Lake Tanganyika and Malawi, forming the west valley with steep slopes. (Figure 14)

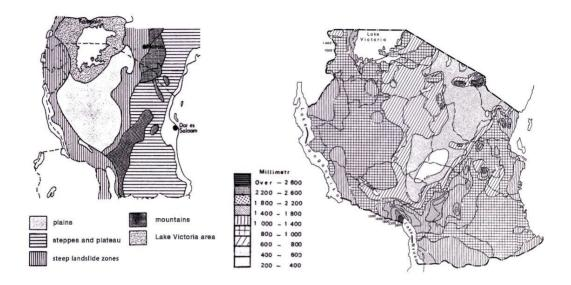


Figure 14. (left) Relief Figure 15. (right) Average annual rainfalls

The amount of rainfall is the greatest in mountain area at the altitude from 1400 to 2600mm, with very narrow part with more than 2600mm. Then, there are the coastal areas and territories around Lakes Victoria and Tanganyika with rainfall of 800-1400mm, and finally, the central plateau with 400-800mm, along with one smaller zone with even smaller amounts of rainfall of only 200-400mm (Figure 15).

This natural surroundings and rainfall with adequate temperature characteristics have created three main climates in Tanzania (Figure 16):

1. WARM AND HUMID TROPICAL CLIMATE

that comprises coastal plains is characterized by annual average temperature of 24°C, maximal temperature of 33°C in March and minimal in July and August of 17°C. The rain season lasts from October to May. The dry season is more fresh and agreeable (Figure 17).

- 2. DRY CLIMATE comprises the central plateau characterized by warm and dry climate with average annual temperature of 22°C and rainfalls of 400-800mm. The nights are cooler and daily temperature demonstrates great variations.
- 3. SEMI-MODERATE CLIMATE comprises zones with hills and mountains where there are no extreme temperature variations, neither hot nor cold, and with the greatest rainfall of 1400-2600mm.

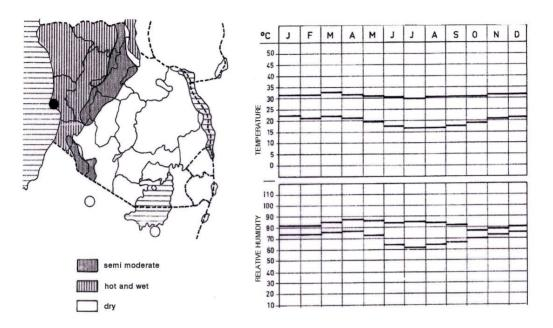


Figure 16. (left) Climates Figure 17. (right) Temperature and humidity in warm-humid climate

3. INSTEAD OF CONCLUSION: PLANNING AND DESIGN CONSIDERING CLIMATE

3.1. How to Start

Adjusting the climate data to the specifications of buildings is relatively easy if the weather is stable and dry. Unfortunately, this is not often the case. The greatest number of settlements has mixed climate conditions, where the annual cycles can include hot, moderate, fresh dry or humid seasons which differ in duration and intensity.

In making decision on the type of construction that is required, the relative length of season has to be considered under such conditions. Even if this is made according to the monthly averages, it will increase the intensity of project data that will be taken into consideration. Architects who conscientiously collect climate information are faced with the confusion over the great number of data that can, it seems, lead to contradictory or incompatible decisions.

Due to this difficulty, many designers rely on intuition, i.e. they rely on the "feeling of climate conditions". Since the possible answers are numerous, the possibility for wrong decision is high. A wrong decision is an expensive one. Responsible designer tests his intuition by longer calculations of heat flows, or even ask an expert to do so. He pays the price of the wrong decision during the working hours, or the consultant's invoice. An

irresponsible designer builds his decisions on the grounds of his intuition and hence transfers the risk to the client who will be the one to pay, or suffer, if intuitions were wrong.

In order to eliminate these difficulties, Carl Mahoney developed a simple series of tables for the presentation and analysis of climate information. His method does not require the knowledge in mathematics. A designer who follows this method is led step by step from climate information to the type of specification for the layout, orientation, shape and structure of the building that is needed as a sketch of the project stage (Mahoney, 1973).

3.2. Example of the City of New Delhi

This example for the application of the Mahoney's method is chosen as specific since this city, situated in the plain of North India, has three climate seasons: (ibid, workshop task)

- a) Hot and dry from March or April until June
- b) Warm and humid from July until October
- c) Fresh and dry from November until February

Unlike Kolkata (India) and Dar el Salam (Tanzania) that are placed in hot, humid climate, the designer's task here is more complex considering the comfort.

The daily span in temperature is wide in this city, during the two dry seasons. It declines with the growth of humid air at the end of June and remains small during the monsoon season. In general, the characteristics of comfort are following. From May until October it is too hot for the comfort during the day and night. During the warm and humid season the airflow is necessary to encourage evaporation. During the hot and dry season the tick walls should be used to keep the inside freshness of daily temperature. The fresh season is pleasant over the day, but nights can be cold.

The authors derived the following recommendations from the existing conditions:

Buildings in this city should reflect the compromise between the conflict demands of the different climate. They should be well distributed to use the breeze from the East and South-East during the humid season. Basis of the project can be compact and rooms placed in two rows, but the inside openings have to enable airflow during the three months of humid season. The heavy walls and roofs have to be used in order to obtain protection against the extreme temperatures. These tick walls will accumulate the heat for the nights.

During the fresh season this is a valuable quality, but during the hot-dry season the accumulated heat will make sleeping outside significant. The windows should be of the middle size in order to secure good inside airflow, with well made tick blinds that should reduce the flow of cold air during the fresh season and the flow of hot and dusty air during the hot and dry season. All this is the result of the following information and analysis completed by the authors. In order to better understand the attached tables, especially tables 5 and 6, attention should be drawn to the following indicators:

a) HUMIDITY INDICATORS

B1 indicates that the airflow is basic. This is applied if high temperature (daily thermal stress = B) is combined with high humidity (B1 = 4) or if high temperature is (daily thermal stress = B) in daily range (dr less than 10° C).

B2 indicates that the airflow is desirable. This is applied if the temperature inside the comfort limits are combined with the high humidity (B1=4)

B3 indicates that precaution against the intrusion of rain is necessary. Problems can be caused by even small amounts of precipitation, but will be inevitable if the rainfall is over 2000 mm per month.

b) INDICATORS OF DRY CLIMATE

C1 indicates the need for thermal accumulation. It is applied if the wide daily range (10° C or more) matches the moderate or small humidity (B1=1,2-3)

C2 indicates the desirability of external space for sleeping. This is necessary if night temperature is high (night thermal stress = 1 (hot) and humidity is small (B = 1 or 2). That will also be necessary when the nights are comfortable outside, but warm inside as a result of the heavy thermal accumulation, humidity group = 1 or 2 and when the daily range is above 10°C.

C3 indicates winter problems or fresh seasons. This happens if daily temperature is below the limit of comfort (daily thermal stress = X).

On the basis of these indicators, the authors recommend the following construction standards:

1. LAYOUT OF BUILDINGS FOR WARM-HUMID CLIMATES

- 1.1 ORIENTATION NORTH-SOUTH for the living rooms
- 1.2 EXTERNAL LAYOUT: airflow through and around buildings
- 1.3 INTERNAL BASE: unilaterally leaned rooms
- 1.4 EXTERNAL OPENINGS: big, protected
- 1.5 EXTERNAL WALLS: thin, protected
- 1.6 EXTERNAL SURFACES: reflexive
- 1.7 INTERNAL WALLS: thin, transparent for the breeze
- 1.8 PORCHES: covered
- 1.9 EXTERNAL COMMUNICATIONS: shaded

NOTE: A special care should be taken to protection against heavy rains, insects

2. LAYOUT OF BUILDINGS FOR HOT-DRY CLIMATES

- 2.1 ORIENTATION NORTH-SOUTH for the living rooms
- 2.2 EXTERNAL LAYOUT: compact planning
- 2.3 INTERNAL BASE: rooms concentrated around the yard

- 2.4 EXTERNAL OPENINGS: small, near the ceiling
- 2.5 EXTERNAL WALLS, ROOF: heavy
- 2.6 EXTERNAL SURFACES: reflexive
- 2.7 INTERNAL WALLS: massive
- 2.8 YARD SURFACES: shaded ground
- 2.9 EXTERNAL COMMUNICATIONS: shaded
- NOTE: A special care to be paid to the protection of sand storms and insects

Therefore, for example, warm and humid climate imposes wide streets as an imperative. Kolkata is in the warm, humid zone and has desirable wind direction from the South. Due to high humidity, the living rooms are oriented towards the prevailing breeze and houses are laid parallel to each other, perpendicular to the wind direction. The houses are sometimes laid in a way that forms the wind corridor, increasing the wind velocity towards the end blocks.

However, the houses in Kolkata do not require protection from sun and air humidity only, but also the protection from excessive rain. Hence, wide porches, various architectural elements that protect from intrusion of rain and sun, then tree-lined streets, terraces, open terrains, etc., contribute to the desirable, i.e. sustainable living in New Kolkata (Salt Lake City) and influence the overall picture of this city by giving it a specific expression.

In the evening when fresh breeze blows in Kolkata, all streets become common spaces, giving the specific atmosphere to the shape of the city. That is the expression of the population's wish to gather into groups, and the first author of this paper had that in mind when, as the author, prepared the conceptualization of the Salt Lake City.

Therefore, while the social and economic promptness was the leading power on the West, the biological unity was the skeleton between the members of one group on the East. The mutual connection between a man and the environment is abstract on the West, while it is specific and direct on the East. It could also be stated that while a man on the West is in the struggle with nature, insomuch is a man on the East adapted to the nature also adapting the nature to his needs.

5. ACKNOWLEDGEMENTS:

This paper has resulted from research within the scientific project: "Spatial, Environmental, Energy and Social Aspects of Developing Settlements and Climate Change – Mutual Impacts", which was financed within the program Technological Development by the Ministry of Education and Science of the Republic of Serbia from 2011 to 2014.

6. REFERENCES

AboulNaga, M., Al-Sallal, K., El Diasty, R. (1997) The impact of city urban patterns on building energy consumption in hot climates: Al-Ain city as a case study. In: Proceedings of ISES Solar World Congress; Taejon, S. Korea, pp. 170–81.

Bajić-Brković, M. and Milaković, M. (2011) Planning and designing urban places in response to climate and local culture: A case study of Mussafah District in Abu Dhabi, Spatium no. 25, pp. 14-22

Bernard, C. (1965) Lessons sur le Phenomenes de la Vie. In UN (1971) Climate and House Design – Vol. I: Design of Low-Cost Housing and Community Facilities. Department of Economic and Social Affair. New York: UN.

Czastka, J. (1997) Traditional Architecture of Abu Dhabi: The Summer House of Sheikh Schakhbut, Tribulus, vol. 7.1

Danilović-Hristić, N. (2012) Prilagođavanje arhitekture bio-klimatskim uslovima sredine na primeru monsunskog modernizma arh. Džefrija Bave. *Arhitektura i urbanizam*, 35, str. 34-41.

Mahoney, C., Material demonstrated at the International Course on Housing, Planning and Building in Bouwcentrum, Rotterdam, Holland, 1973.

Noor, M., 1991. The function and form of courtyard. The Arab house, University of Newcastle upon Tyne, School of Architecture, Center for Architectural research and Department Overseas, pp. 61-72.

Olgyay, V. (1963) *Design with climate – Bioclimatic approach to Architectural Regionalism*. New Jersey: Princeton University Press.

Piaget, J. (1950) The Psychology of Intelligence. In Šulc, K.N. (1974) Egzistencija, prostor i arhitektura. Beograd: Građevinska knjiga.

Sidawi, B. (2012): A conceptual analytic model of the vocabulary of the islamic architectural heritage, *Emirates Journal for Engineering Research*, 17 (1),pp. 47-56.

Sing, T. (1979) Geografija Indii. Moskva: Progress, str. 216, 217-218.

Strabo, as cited in Tošković, D. (ed.) (1980) Urbanization of Libya. Belgrade: Yugoslav Institute for Urbanism and Housing.

Taleghani, M., Behboud, K.T. and Heidari, S. (2010) Energy efficient architectural design strategies in hot-dry area of Iran, *Journal for Engineering Research*, 15 (2), pp. 85-91.

Tošković, D. (1980) Urbanizacija Libije. Beograd: JUGINUS.

Tošković, D. (1989) Urbana sredina i urbanizacija – zemlje u razvoju. Beograd: Naučna knjiga.

Tošković, D. (1986) Uvod u prostorno i urbanističko planiranje. Beograd: GrosKnjiga.

UN (1971) Climate and House Design – Vol. I: Design of Low-Cost Housing and Community Facilities. Department of Economic and Social Affair. New York: UN.

Žorž, R. (1979) Sve o životnoj sredini. Beograd: Bigz.

Sources of illustrations:

Figure 1. Tošković, D. (2008) *Urban environment and urbanization*. Belgrade: Akademska misao. p. 190

Figure 2. ibid., p. 189 Figure 3. ibid., p. 190 Figure 4. ibid., p. 281 Figure 5. ibid., p. 298 Figure 10-12. ibid., p. 118 Figure 13. ibid., p. 119 Figure 14. ibid., p. 235 Figure 15. ibid., p. 236 Figure 16-17. ibid., p. 237. Figure 6. Bajić-Brković, M. and Milaković, M. (2011) Planning and designing urban places in response to climate and local culture: A case study of Mussafah District in Abu Dhabi, *Spatium no.* 25, pp. 14-22.

Figure 7. ibid.

Figure 8. http://www.greenprophet.com/2010/06/5-environment-middle-east-discoveries/

Figure 9. Taleghani, M., Behboud, K.T. and Heidari, S. (2010) Energy efficient architectural design strategies in hot-dry area of Iran, *Journal for Engineering Research*, 15 (2), pp. 85-91.

SUMMARY

In this paper, we have covered both the conditions of living in tropical climate and the consequences on the construction of towns in such environment, demonstrated on the examples of the four countries. The objective of the paper is to instruct professionals – planners and designers, to plan and design with climate in order to achieve sustainability of spatial development taking into account the man and climate. In this context, attention is drawn only to those aspects of the BIOSPHERE that create adequate conditions for the development of settlements: characteristics of vegetation, on the spot, depend on temperatures, amount of rainfall, land and activity of MAN. Methodologically, it is explained HOW TO START in such process of planning and design. Finally, on the example of New Delhi, we tasted many influences on the building of houses by Carl Mahoney tables.